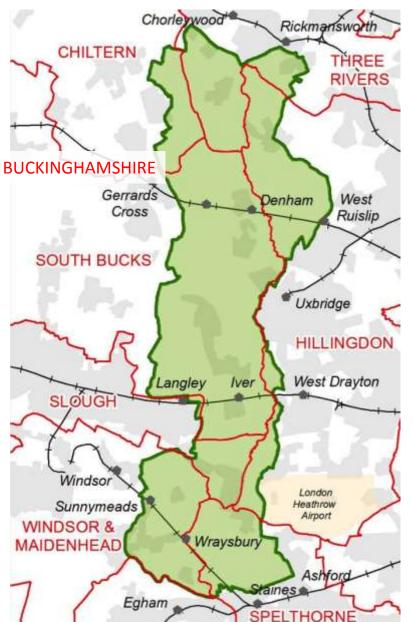
# **Colne Valley Regional Park**





43 square miles >3M people within 10 miles 70 lakes + 200km rivers/canals 100's of green spaces, 5 country parks, 20 Nature Reserves, 13 SSSI's

270km of public rights of way

CVRP - key to fulfilling the positive aspects of Green Belt policy

Key to physical and mental health, biodiversity & farming

Most pressured part of the (inner) Green Belt







#### Landscape

### Recreation

## Countryside 6 OBJECTIVES Rural Economy

# Biodiversity Community







# Members

# **Local Authorities**

Buckinghamshire Council Chalfont St Peter Parish Council Colnbrook with Poyle Parish Council Denham Parish Council Horton Parish Council The Ivers Parish Council London Borough of Hillingdon R B Windsor & Maidenhead Slough Borough Council Surrey County Council Wexham Parish Council Wraysbury Parish Council

## Charities

Angling Trust Buckinghamshire Conservation Trust Chiltern Open Air Museum Chiltern Society Groundwork Hertfordshire Groundwork South Herts & Middx Wildlife Trust Hillingdon Outdoor Activity Centre London Wildlife Trust National Trust Rickmansworth Waterways Trust Surrey Wildlife Trust Sustrans TCV

#### **User Groups**

**Blenheim Angling Society Bucks Natural Environment Partnership Colnbrook Community Association Colnbrook Community Partnership Colne Catchment Action Network Colne Valley Fisheries Consultative Colne Valley Ringing Group Denham Water Ski Club Earthworks Conservation Volunteers Eastcote Conservation Panel Eastcote Residents Association Fisheries Inn Angling Society** Friends of Great Barn Harmondsworth Friends of Pinn Meadows **Friends of Slough Canal** Friends of Stockers Lake **Hillingdon Canals Partnership Hillingdon Narrowboat Association Hillingdon Natural History Society Hillingdon Ramblers Inland Waterways Association Iver & District Countryside Association** Iver Heath Residents Association Maple Cross & west Hyde Residents Maple Lodge Conservation Society **North Harrow Waltonians Angling** Society

Richings Park Residents Association Rickmansworth Residents Association Ruislip & District Natural History Society Ruislip Woods Trust Runnymede & Maple Cross Ringing Group Slough Local Access Forum Spelthorne Natural History Society Three Rivers Joint Residents Association Uxbridge Rovers Angling & Conservation West London Group of the Ramblers West London Model Aeroplane Club Willowbank Association

#### Corporate

Affinity Water Ambush Security Coca Cola Grundon Waste Management Harleyford Valley Lakeside EFW Mad Squirrel Brewery Thames Water

# Statutory

**Environment Agency** 

# Friends of the Colne Valley Park





#### COLNE & CRANE VALLEYS GREEN INFRASTRUCTURE STRATEGY SEPTEMBER 2019 EXECUTIVE SUMMARY





ARUP

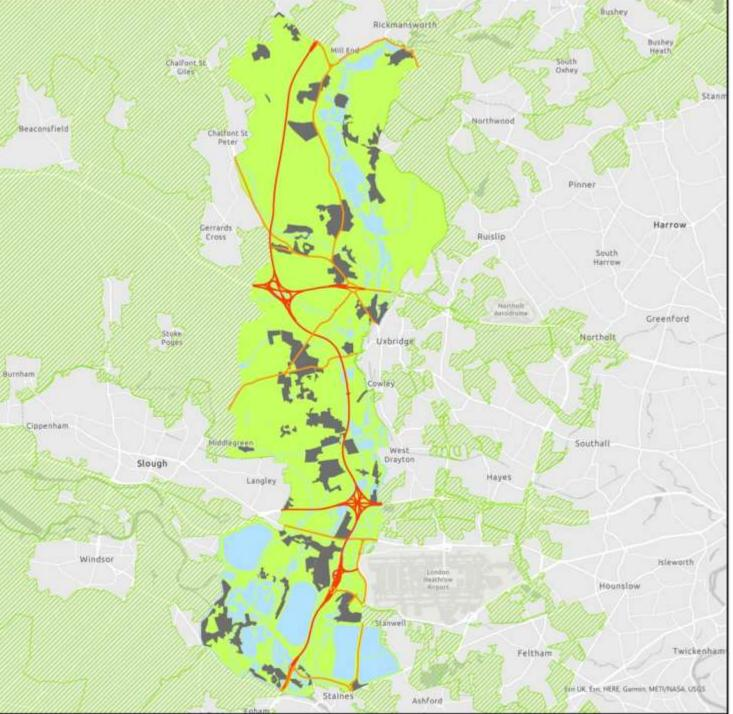


#### The good work to improve the Colne Valley as a resource for people and nature .....



#### Good work frustrated on a daily basis by so much (plus all the development proposals)



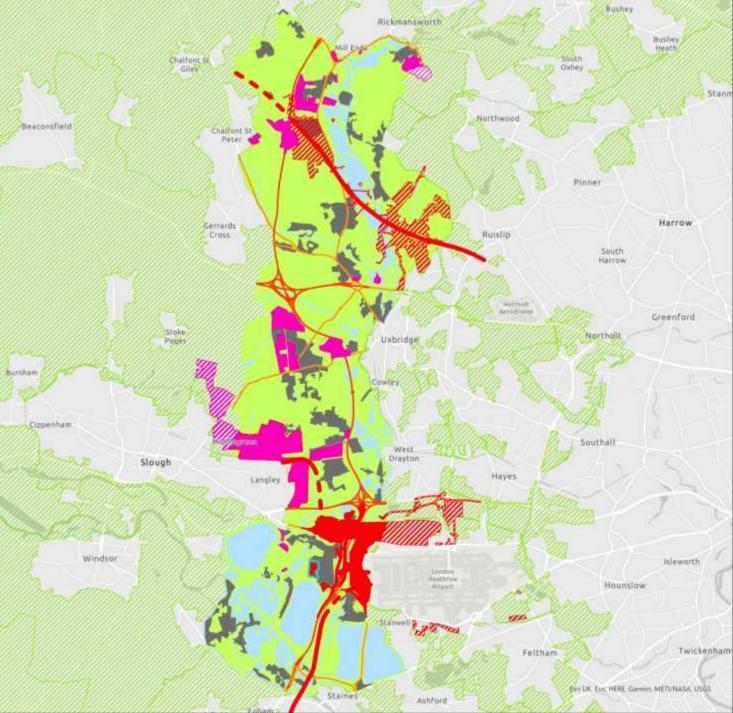


# Colne Valley Regional Park (2018)



Contains OS data © Crown copyright 2021. © Groundwork GDS 2021





# Colne Valley Regional Park (The Future?)

Showing approved schemes (current Pinewood Studios expansion & HS2 works) and if planned proposals (from Local Authorities and others) are followed through



Contains OS data © Crown copyright 2021. © Groundwork GDS 2021





£14 of projects for every £1 invested by local authorities and corporate supporters.



# Thank You



www.colnevalleypark.org.uk Follow on facebook & twitter. Join the Friends of the Colne Valley Park.

